

Affiliated to Savitribai Phule University | ID No: PU/NS/ASC/005/ 1963 | ISO 9001-2015 Certified | NAAC Accredited B College




Criterion 7 – Institutional Values and Best Practices

7.1.2. C: Water conservation facilities available in the Institution

Our college implemented effectively, play a crucial role in sustainable water management, helping to mitigate water scarcity. Water conservation facilities are to reduce water waste, enhance water efficiency, and preserve water resources. Some common water conservation facilities/ water sources include in our campus.

Sr. No.	Particulars
1	The Well
2	Water recycling
3	Sprinkles
4	Bore wells
5	Water Recycling
6	Drip Irrigation Systems
7	Low-Flow Fixtures to reduce water consumption by limiting the flow rate while maintaining functionality.
8	Rainwater Harvesting Systems

Geotag photos

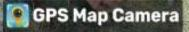


Nashik, Maharashtra, India XR5J+93P, Dawkhar Wadi, Deolali Gaon, Nashik, Maharashtra 422214, India Lat 19.958507° Long 73.8298°

GPS Map Camera



Well& Water collection



Nashik, Maharashtra, India 28/1/A/73, Sadguru Nagar, Indra Gandhi Nagar, Nashik, Maharashtra 422101, India Lat 19.958782° Long 73.829389° 18/03/24 01:21 PM GMT +05:30

Water Conservation

Google

Google



GPS Map Camera

Nashik, Maharashtra, India Bytco College Bus Stand, Nashik - Pune Rd, Gayakhe Colony, Deolali Gaon, Nashik, Maharashtra 422214, India Lat 19.959133° Long 73.830912° 18/03/24 01:13 PM GMT +05:30





GPS Map Camera



Nashik, Maharashtra, India XR4J+M9V, Gayakhe Colony, Deolali Gaon, Nashik, Maharashtra 422214, India Lat 19.956648° Long 73.830621° 19/03/24 02:02 PM GMT +05:30

Bore wells in campus

GPS Map Camera



Nashik, Maharashtra, India XR5J+282, Gayakhe Colony, Nashik Road, Nashik, Maharashtra 422214, India Lat 19.95744° Long 73.83067° 19/03/24 01:55 PM GMT +05:30



Google


110

Construction of the second state of the second

Water tank

GPS Map Camera

Nashik, Maharashtra, India 28/1/A/73, Sadguru Nagar, Indra Gandhi Nagar, Nashik, Maharashtra 422101, India Lat 19.958743° Long 73.829432° 18/03/24 01:21 PM GMT +05:30



GPS Map Camera

Nashik, Maharashtra, India XR5J+93P, Dawkhar Wadi, Deolali Gaon, Nashik, Maharashtra 422214, India Lat 19.958808° Long 73.829795° 18/03/24 01:01 PM GMT +05:30

Waste water recycling

